
Les Lacs Pond Liner Replacement and Site Improvements Project

Public Information Meeting- August 23, 2023







- In 2016 & 2017 Staff made several presentations to Council regarding the failing pond edge and life expectancy of the existing pond liner at Les Lacs Pond. As a result of these presentations, it was determined that staff select a consultant to provide a proposal to begin Schematic level design solutions for:
 - A base project that would remove and replace the pond liner with a simple earthen edge treatment.
 - Look at alternative pond edge treatments for their aesthetic value and durability.
 - Look at additional site and landscape enhancements.
 - Gather public feedback related to the proposed pond edge, site and landscape enhancements.
 - Develop an Opinion of Probable Cost for the options.
- May 23, 2017, Council awarded a contract to Westra Consultants for initial development of Schematic Design and stakeholder involvement for the replacement Les Lacs Pond liner, edge treatments and potential site enhancements.





 Westra Consultants developed a plan for a Base Project which recommended the minimum work that would need to be completed to replace the pond liner, address the failing pond edge, address ADA issues and correct erosion / maintenance concerns.

LEGEND

- PROPERTY BOUNDARY
- (12) EXISTING FOUNTAINS
- EXISTING DECK AND
- EXISTING TREES TO REMAIN
- 05 EXISTING CONCRET
- 06 PROPOSED RETAINING WALLS
- MAKE WALK ADA
- PROPOSED POND OVERFLOW TRASH RACK
- PROPOSED SMOOTHING OF ENTIRE PERIMETER POND EDGE
- APPLY STONE VENEER TO OUTFALL STRUCTURE

DESIGN TIMELINE: 4 - 6 MONTHS

CONSTRUCTION TIMELINE: 6 - 8 MONTHS

TOTAL PROBABLE COST: \$1,358,750.00

BASE COST - POND DEMOLITION, NEW LINER AND NATURAL EDGE: \$790,000

CONCEPT OPTION 1 - POND LANDSCAPE, AMENITY AND SITE IMPROVEMENTS: \$297,000

MATERIALS TESTING, CONSTRUCTION ADMINISTRATION, PERMITTING, LANDSCAPE

ARCHITECTURE AND ENGINEERING, & SURVEYING SERVICES: \$271,750

NOTES:

OPTION 1 INCLUDES THE MINIMUM WORK
REQUIRED TO REPLACE THE LINER, MEET ADA
REQUIREMENTS AND SMOOTH OUT THE POND
EDGE TO IMPROVE MAINTENANCE.









- - 12 PROPOSED ART

FORM AND NATURAL

WIDEN WALKS TO 8' AND

- EXISTING DECKING WITH
- STATIONS ALONG WALK
- 15 PROPOSED BOARDWALK

DESIGN TIMELINE: 6 - 8 MONTHS

ARCHITECTURE AND ENGINEERING & SURVEYING SERVICES: \$856,750 TOTAL PROBABLE COST: \$4,283,750.00

ITEMS SHOWN IN OPTION ENHANCEMENTS. THE ENHANCEMENTS WILL

COMMUNITY INPUT.

- Westra Consultants also developed an Enhanced Project. This option included all site and landscape enhancements that were recommended by the consultant.
- This option was developed to gather public feedback. It was never anticipated that all the recommended elements would be constructed.
- A recommended project and the associated budget would be developed from community input.









COMMENT CARD

Name	Age
Address	#Years of Residency
Email	Male or Female
hone	Owner or Renter


- STONE EDGE ONLY (\$632,185) Decorative stone edge to be chosen per residents' preferences. C1) Flagstone edge at consistent width (\$).
- C2) Stone cap, 18" wide, to hang over water's edge (\$\$) C3) Stone blocks provide seating along edge (\$\$\$).
- NATURAL, CONCRETE, AND STONE EDGES (\$493,200) All three materials (36% Natural / 42% Concrete / 22% Stone Blocks) to
- NO PREFERENCE
- PLANTING Choose from one of the following options:
- NATIVE PLANTINGS (\$792,600) Variety of container grown native Texas grasses to undulate along the pond edge varying from 24"
- HYBRID (\$792,600) Variety of native Texas grasses and formal planting. Pockets of native Texas grasses integrated with formal
- FORMAL (\$792,600) Variety of container grown formal shrubs and groundcover. Plant types to match existing formal landscape esthetic and undulate along pond edge. Provides opportunity for evergreen plant material to maintain seasonal interest year round.
- INTERACTIVE AMENITIES Choose from one or more of the following options:
- GAMES (\$36,250) Table games to promote community engagement.
- MOVEABLE SEATING (\$81,500) Moveable chairs, benches, and tables located on existing decking. FITNESS STATIONS (\$101,500) - Groupings of two to three metal fitness stations along walking path to provide exercise
- NO PREFERENCE
- NONE OF THE ABOVE
- SITE IMPROVEMENT AMENITIES Choose from one or more of the following options:
 - RETAINING WALLS (\$96,300) Utilize stone block walls to provide gentle grade change along pond edge.
 - MEANDERING WALKS (\$401,665) Undulate straight portions of the concrete walk to provide enhanced walking experience. BRIDGE (\$188,500) - Provide an additional circulation route and an opportunity for pedestrians to better engage with the water.
 - BOARDWALK (\$290,000) Provide an additional circulation route and an opportunity for pedestrians to better engage with the water Boardwalk to be concrete with wooden rails.

 - NONE OF THE ABOVE
- **ENVIRONMENTAL AMENITIES** Choose from one or more of the following options:
- EDUCATIONAL SIGNAGE (\$29,000) Attractive, durable, pedestal signage along trail to educate users about the pond ecosystem. AQUATICS (\$229,000) - Aquatic plant material set within the pond to catch and filter stormwater runoff from the neighborhood.
- RAIN-GARDEN (\$43,500) Catch and filter stormwater runoff from the streets by converting concrete flumes into rain-gardens. NO PREFERENCE
- NONE OF THE ABOVE
- AESTHETIC IMPROVEMENT AMENITIES Choose from one or more of the following options:
 - FOUNTAIN AND LED LIGHTING (\$61,625) Provide an attractive and functional fountain for water aeration and circulation.
- ART (\$0) Provide visual interest with art chosen by the Addison Arbor Foundation.
- LIGHT (\$68,150) Provide fifteen tree uplights to enhance evening park experience.
- NO PREFERENCE
- NONE OF THE ABOVE













- From the options developed by Westra, staff developed a web site that allowed the community to build their preferred project and understand the costs associated with the selections they made.
- Residents were asked to provide information related to:
 - **Edge Conditions**
 - **Planting Enhancements**
 - Interactive Amenities
 - **Site Improvement Amenities**
 - **Environmental Amenities**
 - Aesthetic Improvements
- Staff made a presentation to Council April 9, 2019, giving and overview of the input that was gathered from the community. The following slides illustrate the results of that input.

ADDISON

1 EDGE CONDITIONS



Description - Earthen edge with sod gently sloping and terminating at water line.



Description - Formed concrete border approximately 12" wide. Color and finish to be determined. Cost - \$632,185







Description - Decorative stone edge to be chosen per residents' preferences. C1) Flagstone edge at consistent width (\$). C2) Stone cap, 18" wide, to hang over water's edge (\$\$), C3) Stone blocks provide seating along edge (\$\$\$). Cost - \$632,185



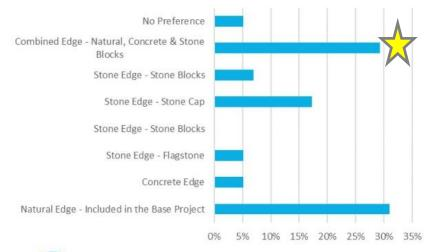




Description - All three materials (36% Natural / 42% Concrete / 22% Stone Blocks) to be used throughout the site as shown in Option 2.

Cost - \$493,200







Star denotes staff recommendation made to Council April 2019

6



PLANTING



Description - Variety of container grown native Texas grasses to undulate along the pond edge varying from 24"-36" in

Cost - \$792,600



Description - Variety of native Texas grasses and formal planting. Pockets of native Texas grasses integrated with formal planting to meander along the pond edge.

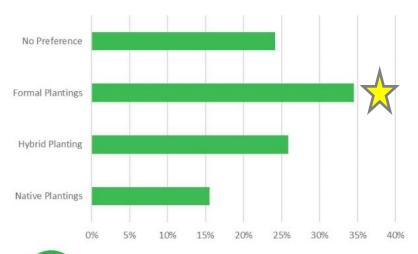
Cost - \$792,600



Description - Variety of container grown formal shrubs and groundcover. Plant types to match existing formal landscape aesthetic and undulate along pond edge. Provides opportunity for evergreen plant material to maintain seasonal interest

Cost - \$792,600







Star denotes staff recommendation made to Council April 2019

ADDISON

3 INTERACTIVE AMENITIES







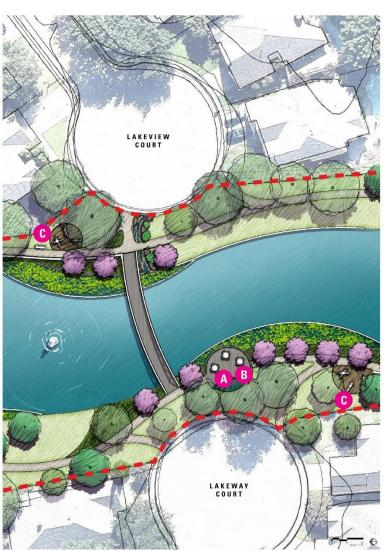
Description - Table games to promote community engagement. Cost - \$36,250

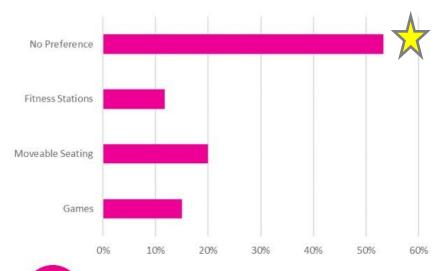


Description - Moveable chairs, benches, and tables located on existing decking. Cost - \$81,500



Description - Groupings of two to three metal fitness stations along walking path to provide exercise opportunities. Cost - \$101.500







Star denotes staff recommendation made to Council April 2019

ADDISON

4 SITE IMPROVEMENT AMENITIES



Description - Utilize stone block walls to provide gentle grade change along pond edge.

Cost - \$96,300



Description - Undulate straight portions of the concrete walk to provide enhanced walking experience. Cost - \$401,665

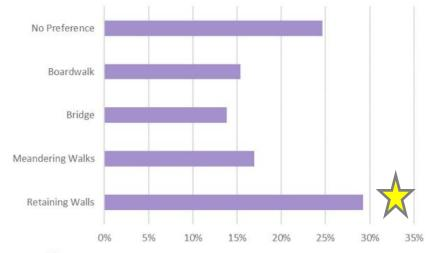




Description - Provide an additional circulation route and an opportunity for pedestrians to better engage with the water. Bridge to be metal that is painted black. Boardwalk to be concrete with wooden rails.

Cost - C1 Bridge \$188,500 / C2 Boardwalk \$290,000







Star denotes staff recommendation made to Council April 2019

ADDISON

5 ENVIRONMENTAL AMENITIES



Description - Attractive, durable, pedestal signage along trail to educate users about the pond ecosystem. Cost - \$29,000

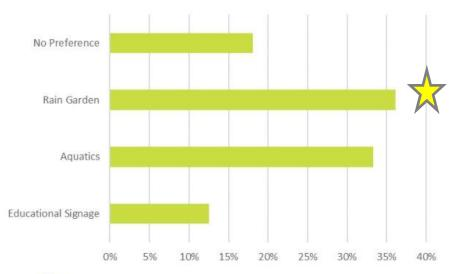


Description - Aquatic plant material set within the pond to catch and filter stormwater runoff from the neighborhood. Cost - \$229,000



Description - Catch and filter stormwater runoff from the streets by converting concrete flumes into rain-gardens. Cost - \$43.500







Star denotes staff recommendation made to Council April 2019



6 AESTHETIC IMPROVEMENT AMENITIES



Description - Provide an attractive and functional fountain for water aeration and circulation. Add LED lights. Cost - \$61,625

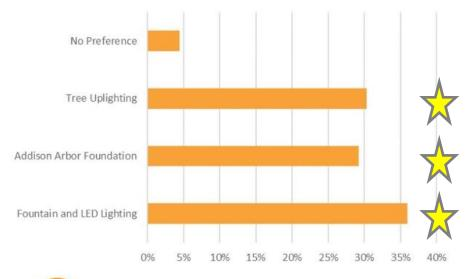


Description - Provide visual interest with art chosen by the Addison Arbor Foundation.



Description - Provide tree uplights to enhance evening park experience.





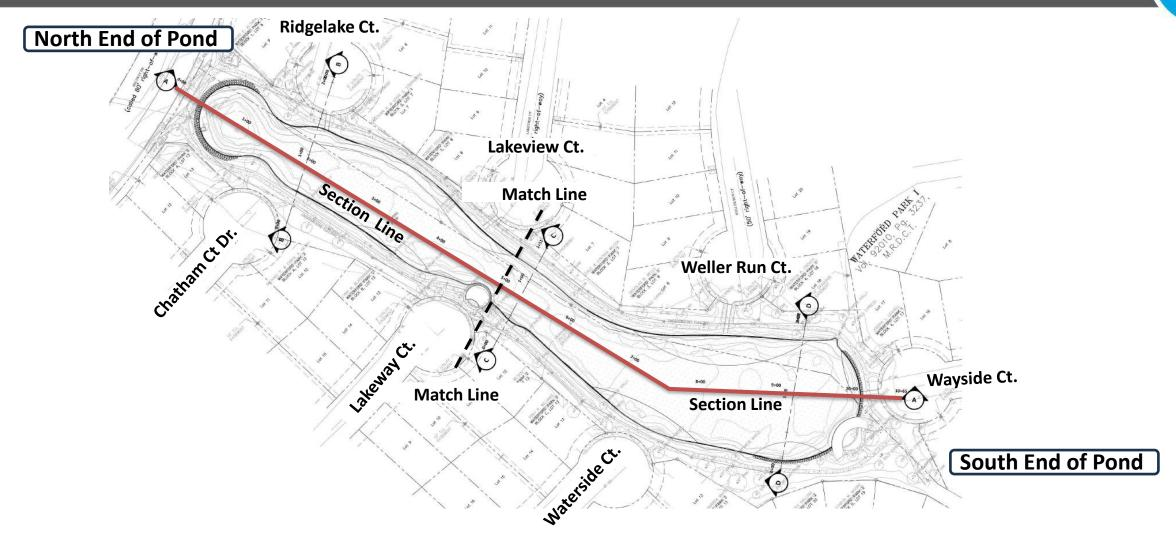


Star denotes staff recommendation made to Council April 2019

- (ADDISON
- Staff used the community's preferences for amenities gathered in Imagine Addison to present a recommended project to the 2019 Bond Election Committee.
- The November 5th, 2019, Bond Election approved \$3,282,110 for the Les Lacs Pond Improvements Project as a part of Proposition C. Approved elements of the project, if budget allows are as follows:
 - BASE BID-POND LINER REPLACEMENT WITH HDPE LINER-(CLAY LINER- ALTERNATE BID 1, CLAY LINER AND DEEPING TO 8'-ALTERNATE BID 2)
 - ADA IMPROVEMENTS AND RETAINING WALLS (INCLUDED IN POND LINER BASE BID AND ALTERNATE BIDS 2 AND 3)
 - BASE BID- LANDSCAPE (LAKE EDGE COMBINATION OF NATURAL, CONCRETE AND STONE & LANDSCAPE BEDS)
 - LANDSCAPE ALTERNATE 1- (POND FOUNTAINS & LIGHTS)
 - LANDSCAPE ALTERNATE 2- (TREE UPLIGHTS ON EXISTING TREES)
 - LANDSCAPE ALTERNATE 3- (RAIN GARDENS AND SIDEWALK CROSSINGS)
 - LANDSCAPE ALTERNATE 4- (SCREENING WALL DECORATIVE MOSAIC ALONG BELTWAY DRIVE)

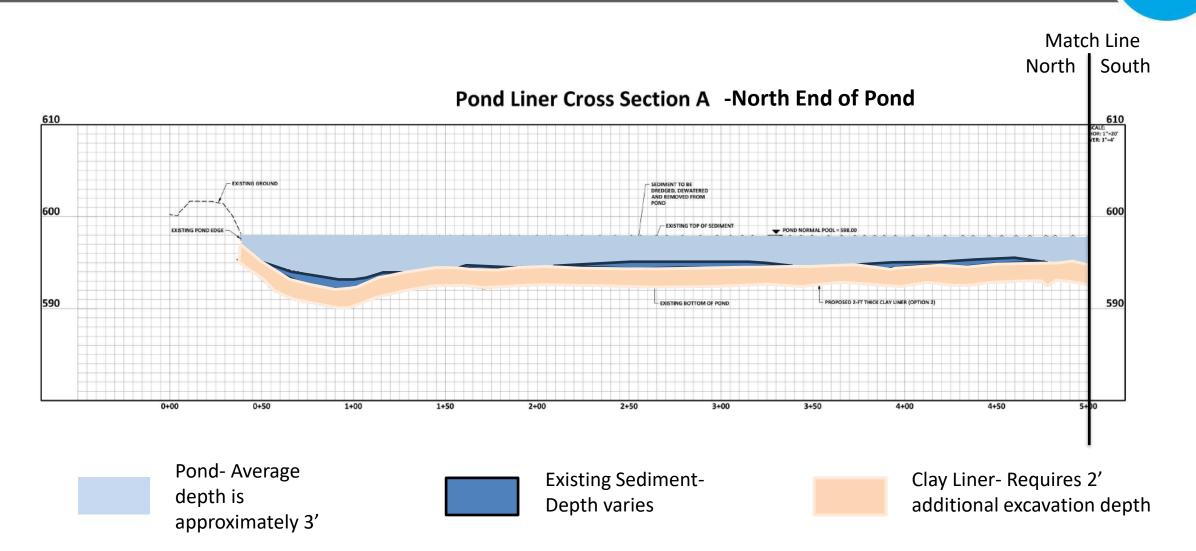
Design- Bathymetric (underwater) Survey





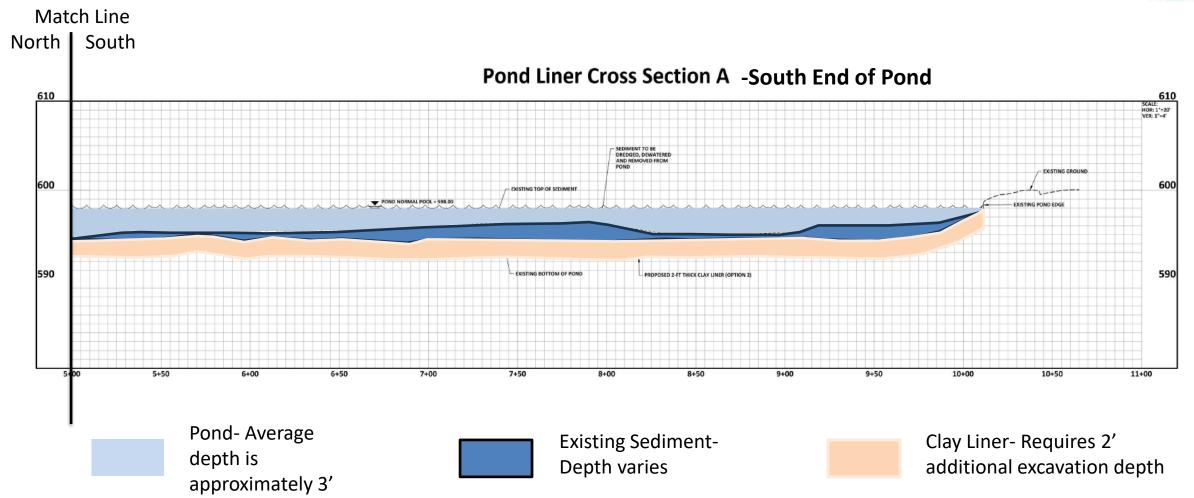
Design- Bathymetric (underwater) Survey





Design- Bathymetric (underwater) Survey





Design- Failing Pond Liner



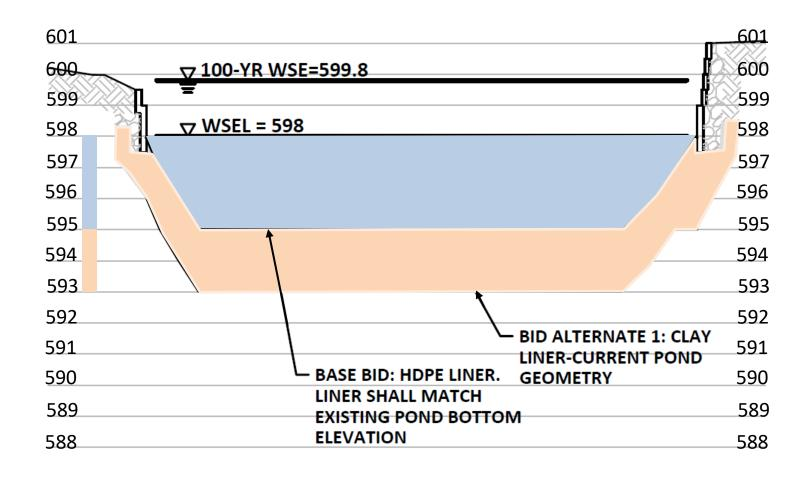






Design-Base Bid and Alternate 1 Bid

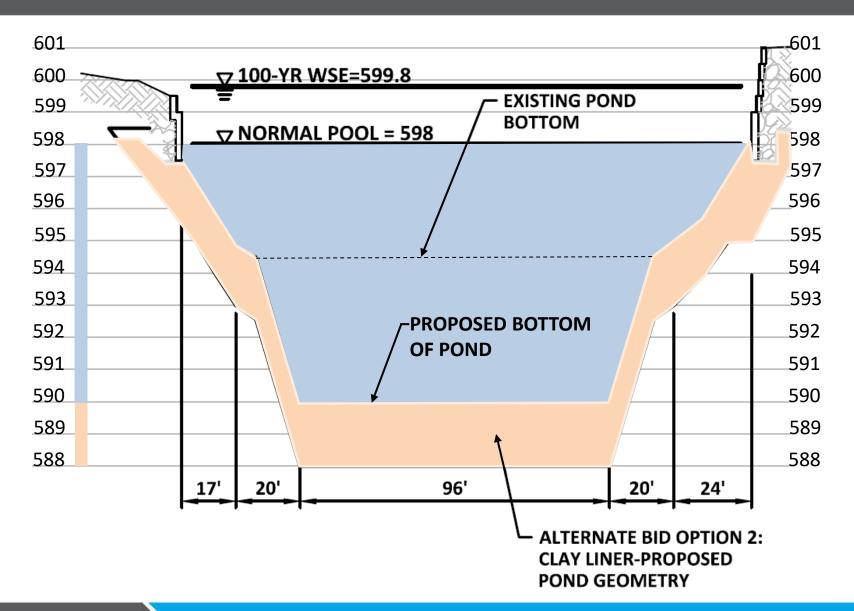




Base Bid and Bid Alternate 1

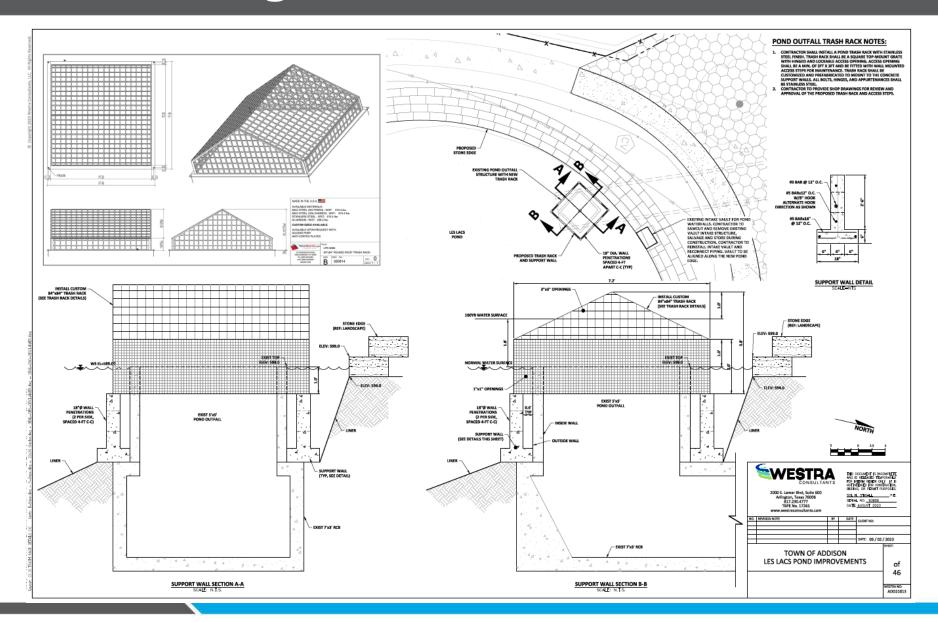
Design- Alternate 2 Bid



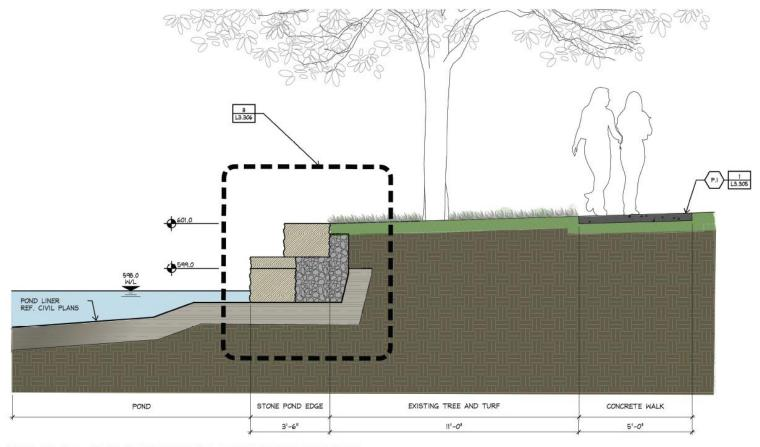


Stormwater Management- Trash Rack





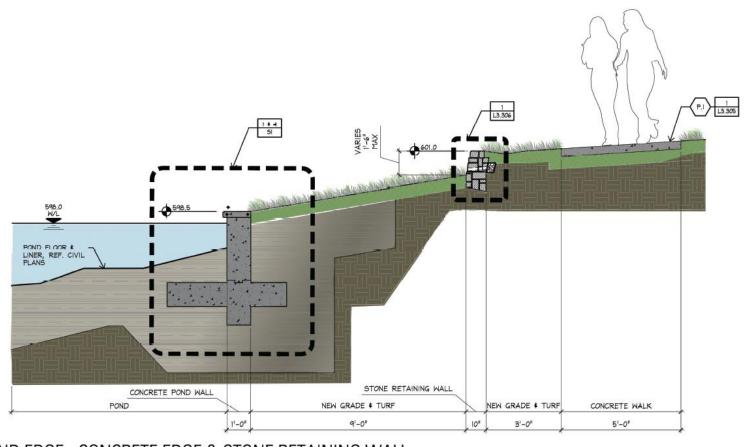




POND EDGE - CUT STONE EDGE AT PROTECTED TREE

SCALE: 1/2"=1'-0"

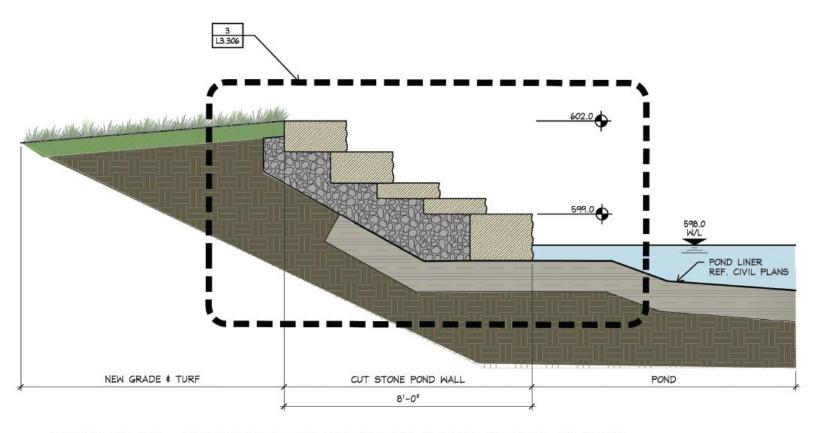




2 POND EDGE - CONCRETE EDGE & STONE RETAINING WALL
SECTION

SCALE: 1/2"=1'-0"

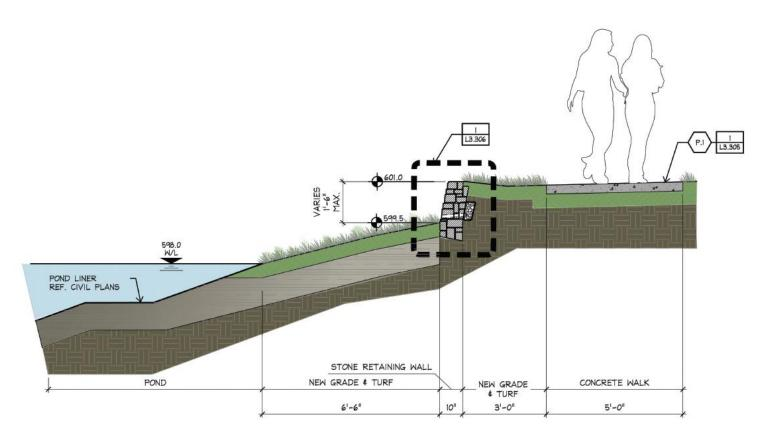




3 POND EDGE - CUT STONE EDGE WITH VARIED STONE HEIGHT

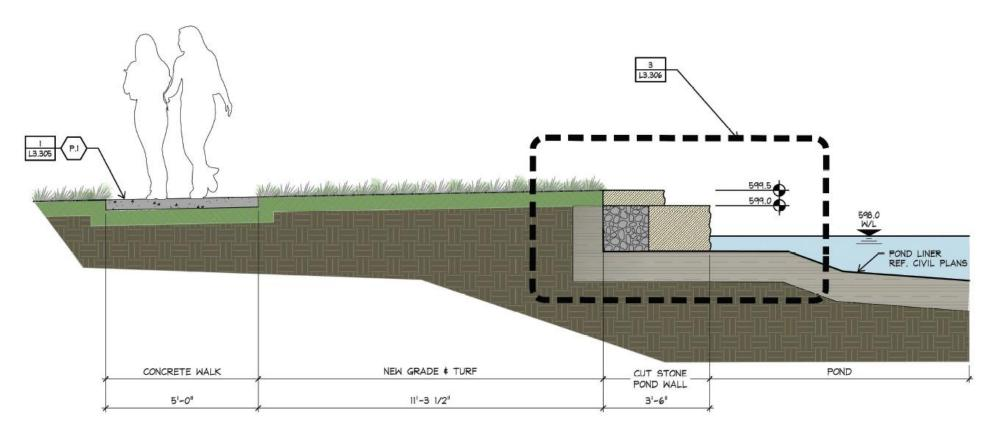
SCALE: 1/2"=1'-0"





2 POND EDGE - NATURAL EDGE & STONE RETAINING WALL

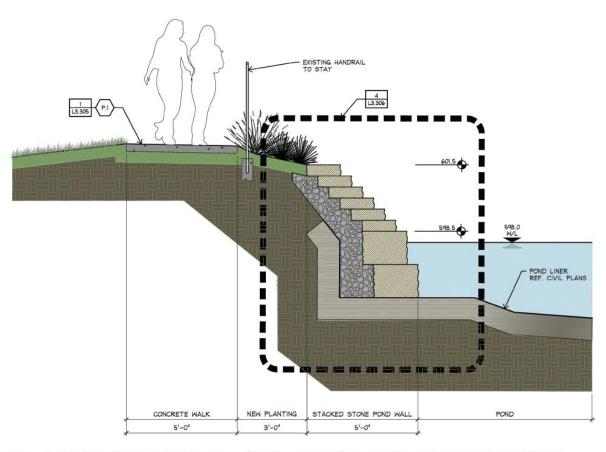




POND EDGE - CUT STONE EDGE WITH TWO STONE LAYERS

SECTION SCALE: 1/2"=1'-0"



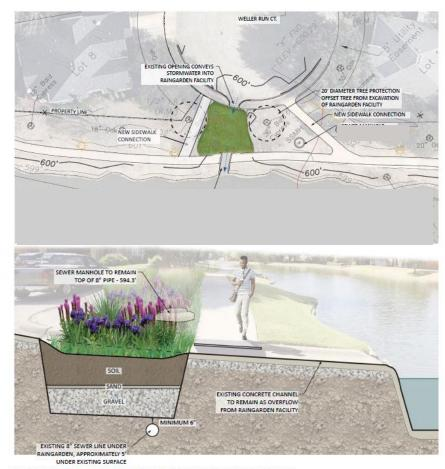


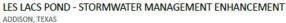
2 POND EDGE - NEW STACKED STONE WALL (TIGHT STACK) AT EXISTING WEST OVERLOOK
SECTION

SCALE: 1/2"=1'-0"

Design Elements- Rain Gardens Alternate















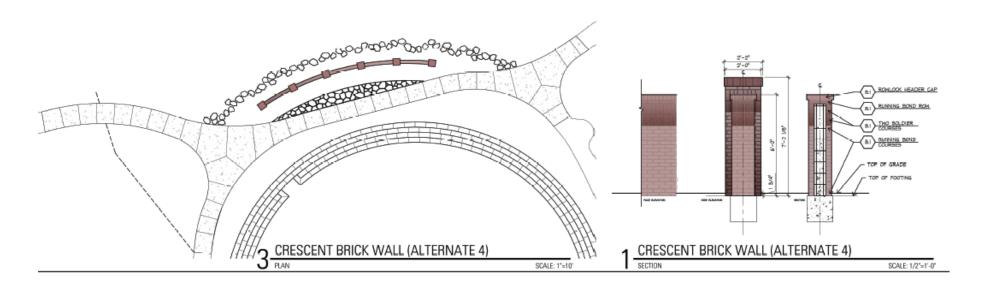


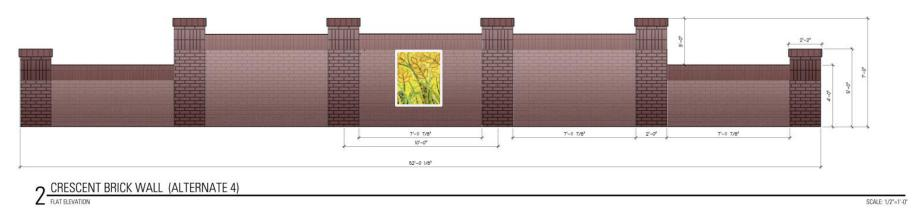




Design Elements- Crescent Brick Wall- Alternate (ADDISON)







Mosaic Art to be Provided by the Addison Arbor Foundation

Contractor Procurement- CSP Process

- ADDISON
- The Competitive Sealed Proposal Process guides the selection of a contractor based on best value to the Town of Addison.
 This process is a method of procurement in accordance with Texas Government Code Chapter 2269, Subchapter D.
- The Owner will consider the Contract Price, Statement of Qualifications and other criteria requested of the Offerors to determine which Proposal offers the best value to the Owner. The Proposals will be evaluated using the criteria and weighting described below.

Rating Category	Description	Weighting Value
Α	Proposed Contract Price	50%
В	Similar Project References (Pond Liner)	25%
С	Listing of Proposed Suppliers and Subs/ Staff	15%
D	Construction Time based on Calendar Days	10%
Total		100%

Construction Considerations





- CONTRACTORS WILL BE SELECTED BY COMPETITIVE SEALED PROPOSAL OR BEST VALUE TO THE TOWN OF ADDISON.
- ALL PROPOSING CONTRACTOR'S SUBS TO BE PRE-QUALIFIED TO HAVE POND LINER REPLACEMENT EXPERIENCE- 5 YEARS MIN.
- WORKING HOURS WILL BEGIN AT 8:00 A.M. AND END AT 5:00 P.M.
- CONTRACTOR PARKING OR EQUIPMENT STORAGE ON THE 7 CUL-DE-SAC STREETS WILL BE PROHIBITED. MINOR EXCEPTIONS.
- SOUTH SIDE OF BELTWAY DR. WILL BE CLOSED FROM LES LACS AVENUE TO PROTON DRIVE TO BE USED AS CONSTRUCTION ENTRANCE AND CONTRACTOR VEHICLE AND EQUIPMENT PARKING. THIS IS THE ONLY INGRESS/EGRESS TO AND FROM THE SITE.
- NORTH SIDE OF BELTWAY DR. WILL BE TWO-WAY FROM LES LACS AVENUE TO PROTON DRIVE.
- CONSTRUCTION IS EXPECTED TO TAKE APPROXIMATELY 10 TO 12 MONTHS TO COMPLETE

Construction Considerations





- TOWN STAFF WILL INSPECT THE PROJECT ON A DAILY BASIS.
- REGULAR UPDATES WILL BE PROVIDED ON THE LES LACS POND IMPROVEMENTS PROJECT CONSTRUCTION PAGE.
- A CLOSED SYSTEM PERIMETER FENCE WILL BE PROVIDED WITH OPAQUE SCREENING TO MITIGATE VIEWS TO THE CONTSTRUCTION SITE FROM PRIVATE PROPERTIES.
- GRASS INSIDE AND IMMEDIATELY OUTSIDE THE PERIMETER FENCE WILL BE KEPT AT 4" OR BELOW.
- NO CHANGES WILL BE MADE TO PRIVATE PROPERTY AS A RESULT OF THIS PROJECT. SITE SURVEY LOCATED ALL PRIVATE PROPERTY.
- UNPLEASANT ODORS MAY BE PRESENT, ESPECIALLY DURING THE SEDIMENT REMOVAL PROCESS.
- IF ALTERNATE BIDS ARE CHOSEN INVOLVING ROCK REMOVAL, THE PROJECT SITE MAY BECOME LOUD FOR PERIODS OF TME DURING THE DAYTIME ONLY.

Construction- Access & Storage

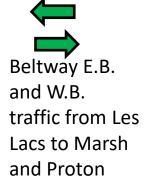


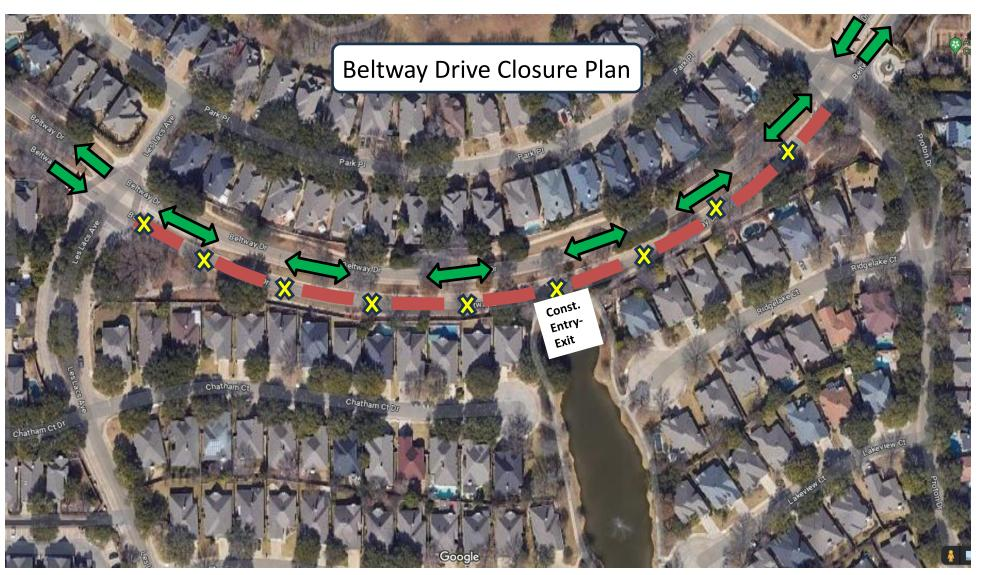


Beltway E.B. Lane Closure Les Lacs to Proton



Beltway two-Way traffic N. side of road



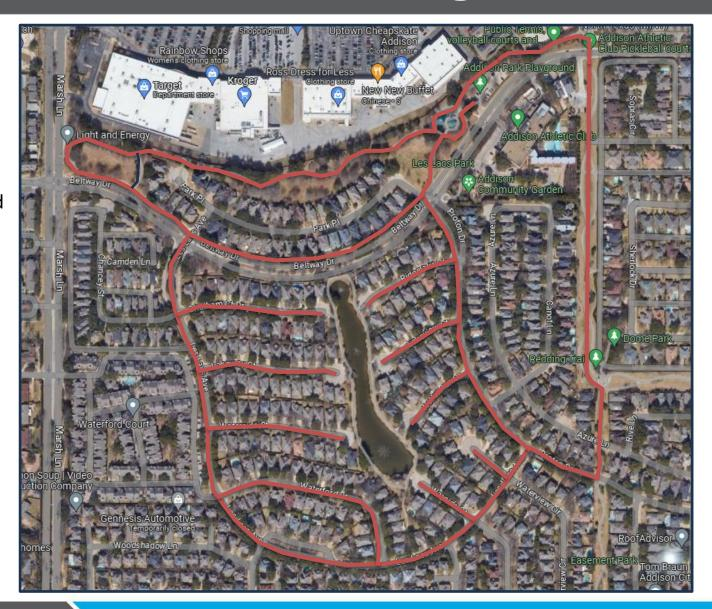


Construction- Alternate Walking Paths



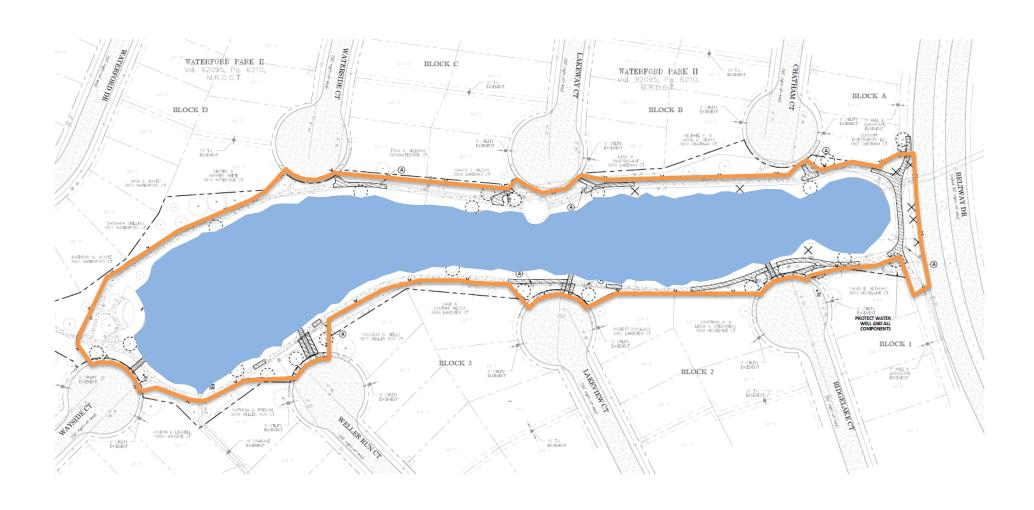
Alternate Walking Paths

- Les Lacs Trail from north end of Redding Trail to Marsh Ln and back to Les Lacs Park Parking lot and AAC.
- Redding Trail from Beltway
 Dr. to Proton Drive and Les
 Lacs Avenue Public
 Sidewalks.



Construction- Perimeter Fencing & Dewatering





THE END

Les Lacs Pond Liner Replacement and Site Improvements Project

Public Information Meeting- August 23, 2023

